

A1 Birtley to Coal House

Scheme Number: TR010031

6.2 Environmental Statement – Figures Figure 7.7 Viewpoint Photomontages – Viewpoint 5 – A

APFP Regulation 5(2)(a) Planning Act 2008 Infrastructure Planning (Applications: Prescribed Forms and Procedure) Regulations 2009

Volume 6



Infrastructure Planning

Planning Act 2008

The Infrastructure Planning (Applications: Prescribed Forms and Procedures) Regulations 2009

A1 Birtley to Coal House


Development Consent Order 20[xx]

Environmental Statement - Figures

Regulation Reference:	APFP Regulation 5(2)(a)
Planning Inspectorate Scheme Reference	TR010031
Application Document Reference	TR010031/APP/6.2
Author:	A1 Birtley to Coal House Project Team, Highways England

Version	Date	Status of Version
Rev 0	14 August 2019	Application Issue






highways england

A1 Birtley to Coal House Scheme

Figure 7.7.1 Sheet 1 of 20 Viewpoint 5 - Banesley Lane Woodland Summer Existing View

Not representative of scale and distance





highways england


A1 Birtley to Coal House Scheme

Figure 7.7.1 Sheet 2 of 20
Viewpoint 5 - Banesley Lane Woodland
Embankment Option Summer Year of Opening

Not representative of scale and distance

NZ 24290 58167 Sigma 50mm f1.4 DG HSM | A (Canon) OS Reference: Horizontal Field of View: 120° Lens: Direction of View: NORTH EAST Vertical Field of View: 27° Camera Height: 1.5m Distance to Scheme: 550m CANON EOS 5DS Date & Time: 31/7/18 15:30 Camera:





highways england

A1 Birtley to Coal House Scheme

Figure 7.7.1 Sheet 3 of 20 Viewpoint 5 - Banesley Lane Woodland Embankment Option Summer Design Year

Not representative of scale and distance

OS Reference: Direction of View: NORTH EAST Distance to Scheme: 550m

NZ 24290 58167

Horizontal Field of View: Vertical Field of View: Camera:

120° 27° CANON EOS 5DS Lens: Camera Height: 1.5m Date & Time:

Sigma 50mm f1.4 DG HSM | A (Canon) 31/7/18 15:30

6.2 HE PIN HE551462



OS Reference : NZ 24
Direction of View: NORT
Distance to Scheme: 550m


NZ 24290 58167 NORTH EAST 550m Horizontal Field of View: Vertical Field of View: Camera: 120° 27° CANON EOS 5DS

Lens: Camera Height: Date & Time: Sigma 50mm f1.4 DG HSM | A (Canon) 1.5m 31/7/18 15:30

View flat at comfortable arm's length. If viewing this image on a screen, enlarge to full screen height.

Figure 7.7.1 Sheet 4 of 20 Viewpoint 5 - Banesley Lane Woodland Embankment Option Summer 40° Single Frame HE551462-WSP-6.2-ZZ-PH-LE-003





highways england

A1 Birtley to Coal House Scheme

Figure 7.7.1 Sheet 5 of 20
Viewpoint 5 - Banesley Lane Woodland
Viaduct Option (6 Span) Summer Year of Opening

6.2

OS Reference: NZ 24290 58167 Direction of View: NORTH EAST Distance to Scheme: 550m

Horizontal Field of View: Vertical Field of View: Camera:

120° 27° CANON EOS 5DS


Sigma 50mm f1.4 DG HSM | A (Canon) Lens: Camera Height: 1.5m Date & Time:

31/7/18 15:30

Not representative of scale and distance HE PIN HE551462

WSP Project Number: 70041947





highways england

A1 Birtley to Coal House Scheme

Figure 7.7.1 Sheet 6 of 20
Viewpoint 5 - Banesley Lane Woodland
Viaduct Option (6 Span) Summer Design Year

120°

Lens: Camera Height: 1.5m

Sigma 50mm f1.4 DG HSM | A (Canon)

Not representative of scale and distance

Scale	Drawn	Eng. Check	Approved	Authorised	
NTS	SW	AW	AW	NJA	
Original Size A3	Date DEC18	Date DEC18	Date DEC18	Date DEC18	
Drawing Number HE PIN HE551462		l Originator WSP	Volume 6.2	PO1	
ZZ Section Type	lip	PH Direction Type	LE 003	PW Stage Co	

OS Reference: Direction of View: NORTH EAST Distance to Scheme: 550m

NZ 24290 58167

Horizontal Field of View: Vertical Field of View: Camera:

27° CANON EOS 5DS

Date & Time:



OS Reference: Direction of View: NORTH EAST Distance to Scheme: 550m

NZ 24290 58167

Horizontal Field of View: Vertical Field of View: Camera:

120° 27° CANON EOS 5DS


Lens: Camera Height: Date & Time:

Sigma 50mm f1.4 DG HSM | A (Canon)

1.5m 31/7/18 15:30 View flat at comfortable arm's length. If viewing this image on a screen, enlarge to full screen height.

Figure 7.7.1 Sheet 7 of 20 Viewpoint 5 - Banesley Lane Woodland Viaduct Option (6 Span) Summer 40° Single Frame HE551462-WSP-6.2-ZZ-PH-LE-003





highways england

A1 Birtley to Coal House Scheme

Figure 7.7.1 Sheet 8 of 20
Viewpoint 5 - Banesley Lane Woodland
Viaduct Option (7 Span) Summer Year of Opening

OS Reference: Direction of View: NORTH EAST Distance to Scheme: 550m

NZ 24290 58167

Horizontal Field of View: Vertical Field of View: Camera:

120° 27° CANON EOS 5DS


Lens: Camera Height: 1.5m Date & Time:

Sigma 50mm f1.4 DG HSM | A (Canon) 31/7/18 15:30

Not representative of scale and distance

Scale		Drawn		Eng. Check		Approved	Approved		Authorised	
NTS		SW	- 1	AW		1	AW		NJA	
Original Size A3		Date DEC18		Date DEC18		Date DE(Date DEC18		Date DEC18	
Drawing Number HE PIN HE551462				Originator WSP		l Volume 6.2			Revision PO1	
ZZ Section	Type	lip		Direction	PH Type	LE I Role	003 Number		PW Stage Coo	





highways england

A1 Birtley to Coal House Scheme

Figure 7.7.1 Sheet 9 of 20
Viewpoint 5 - Banesley Lane Woodland
Viaduct Option (7 Span) Summer Design Year

OS Reference: Direction of View: NORTH EAST Distance to Scheme: 550m

NZ 24290 58167

Horizontal Field of View: Vertical Field of View: Camera:

120° 27° CANON EOS 5DS

Lens: Camera Height: 1.5m Date & Time:

Sigma 50mm f1.4 DG HSM | A (Canon) 31/7/18 15:30

Not representative of scale and distance

Scale	D	rawn	Eng. Check		Approved		Authorised	
NTS		SW	AW		AW		NJA	
Original Size A3	D	DEC18	Date DEC18		Date DEC18		Date DEC18	
Drawing Number HE PIN HE551462			Originator WSP		6.2			PO1
ZZ Section 13	Tyne	Lin	Direction	PH Tyrne	LE L Role	003		PW Stage Cod

If you need help accessing this or any other Highways England information, please call 0300 470 4580 and we will help you.

© Crown copyright 2019.

You may re-use this information (not including logos) free of charge in any format or medium, under the terms of the Open Government Licence. To view this licence:

visit www.nationalarchives.gov.uk /doc/open-government-licence/ write to the Information Policy Team, The National Archives, Kew, London TW9 4DU, or email

psi@nationalarchives.gsi.gov.uk.

This document is also available on our website at www.gov.uk /highways

If you have any enquiries about this document A1BirtleytoCoalhouse@highwaysengland.co.uk or call **0300 470 4580***.

*Calls to 03 numbers cost no more than a national rate call to an 01 or 02 number and must count towards any inclusive minutes in the same way as 01 and 02 calls.

These rules apply to calls from any type of line including mobile, BT, other fixed line or payphone. Calls may be recorded or monitored.

Registered office Bridge House, 1 Walnut Tree Close, Guildford GU1 4LZ Highways England Company Limited registered in England and Wales number 09346363